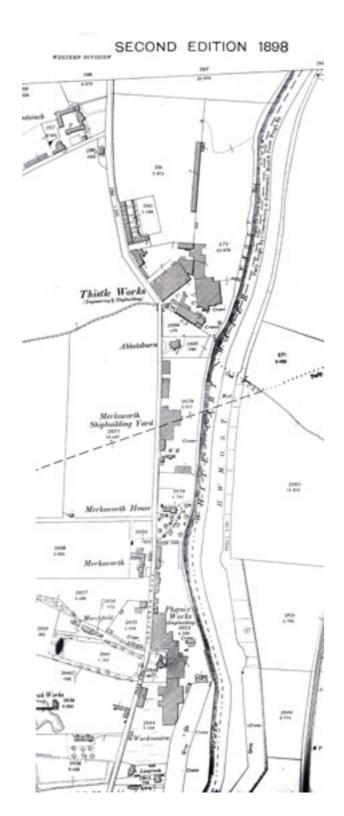
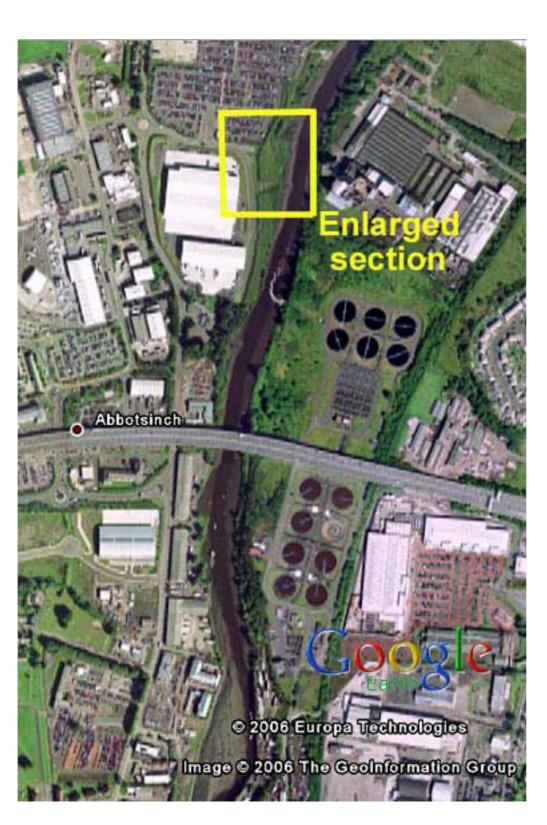

Thistle Yard maps 1898 and 2006







Enlarged section: Note that you can still see the blocks supporting the original slipways.



1898

2006